The Journal of Caribbean Ornithology

RESEARCH ARTICLE

Vol. 30(1):57-68. 2017

Forest disturbance has negative consequences for the persistence of Jamaica's threatened and endangered bird species in Cockpit Country

Herlitz Davis



A Special Issue on the Status of Caribbean Forest Endemics



The Journal of Caribbean Ornithology

Special Issue: Status of Caribbean Forest Endemics

www.birdscaribbean.org/jco ISSN 1544-4953 https://doi.org/10.55431/jco.2017.30(1).57-68

RESEARCH ARTICLE Vol. 30(1):57-68. 2017



www.birdscaribbean.org

Forest disturbance has negative consequences for the persistence of Jamaica's threatened and endangered bird species in Cockpit Country

Herlitz Davis

Abstract Cockpit Country is a globally important area for Jamaica's threatened and endangered bird species. But habitat disturbance and degradation due to lumber and yam stick extraction, small-scale agriculture, and bauxite mining threaten to disrupt the sensitive ecological processes that maintain both the species and the habitat. Analysis of anthropogenic forest disturbance and point count survey data for birds suggests an association between forest disturbance and bird distribution patterns in Cockpit Country. Threatened and endangered birds such as Plain Pigeon (*Patagioenas inornata exigua*), Crested Quail-Dove (*Geotrygon versicolor*), and Jamaican Blackbird (*Nesopsar nigerrimus*) had greater association with undisturbed forest than species of least conservation concern such as Common Ground-Dove (*Columbina passerina*) and Gray Kingbird (*Tyrannus dominicensis*). Although the observed distribution patterns revealed a suite of bird species that could be utilized for monitoring forest disturbance, the approach used in this study needs to be better developed before implementation in Cockpit Country. The results also have implications for the persistence of threatened and endangered bird species given the lack of clarity about boundaries, proper forest management and enforcement, and ongoing efforts to mine bauxite in the area.

Keywords birds, Cockpit Country, endangered, forest disturbance, threatened

Resumen El disturbio forestal tiene consecuencias negativas para la subsistencia de las aves amenazadas y en peligro de Jamaica en Cockpit Country—Cockpit Country es un área de importancia mundial para las especies de aves amenazadas y en peligro de Jamaica. Sin embargo, la degradación y el disturbio de hábitat producto de la tala y la extracción de ñame, la agricultura a pequeña escala y la explotación de bauxita amenazan con interrumpir los sensibles procesos ecológicos que mantienen tanto a las especies como al hábitat. El análisis de los disturbios forestales por causas antropogénicas y los datos de muestreos de puntos de conteo de aves sugiere una asociación entre el disturbio forestal y los patrones de distribución de aves en Cockpit Country. Especies amenazadas y en peligro como *Patagioenas inornata exigua, Geotrygon versicolor y Nesopsar nigerrimus* tuvieron una mayor asociación con bosques no perturbados que especies de menor preocupación como *Columbina passerina* y *Tyrannus dominicensis*. Aunque los patrones de distribución observados revelan que podría utilizarse un grupo de aves para el monitoreo del disturbio forestal, el enfoque empleado en este estudio necesita ser desarrollado mejor antes de su implementa-ción en Cockpit Country. Los resultados también tienen implicaciones para la subsistencia de especies de aves amenazadas y en peligro dada la falta de claridad sobre los límites, la aplicación de la ley la presencia de un manejo forestal adecuado, así como los esfuerzos en curso para la extracción de bauxita en el área.

Palabras clave amenazadas, aves, Cockpit Country, disturbio forestal, en peligro

Résumé Conséquences négatives des perturbations des forêts pour le maintien des espèces d'oiseaux menacées et en danger à Cockpit Country en Jamaïque—Cockpit Country est une aire d'importance mondiale pour les espèces d'oiseaux menacées et en danger de la Jamaïque. Toutefois, la perturbation et la dégradation des habitats en raison de l'exploitation du bois et de l'igname, l'agriculture à petite échelle et les mines de bauxite menacent de modifier les processus écologiques sensibles qui maintiennent les espèces et les habitats. L'analyse des perturbations d'origine anthropique de la forêt et des comptages des oiseaux par points suggère l'existence d'un lien entre la perturbation de la forêt et les modèles de répartition des oiseaux à Cockpit Country. Les oiseaux menacés et en danger comme le Pigeon simple (*Patagioenas inornata exigua*), la Colombe versicolore (*Geotrygon versicolor*), et le Carouge de la Jamaïque (*Nesopsar nigerrimus*) sont plus fortement associés à la forêt non perturbée que les espèces dont la conservation est moins préoccupante telles que la Colombe à queue noire (*Columbina pas*-

Department of Life Sciences, University of the West Indies, Mona, Kingston 7, Jamaica, W.I.; e-mail: <u>inornis@gmail.com</u>

serina) et le Tyran gris (*Tyrannus dominicensis*). Bien que les schémas de répartition observés aient mis en évidence une série d'espèces d'oiseaux qui permettrait de suivre les perturbations forestières, l'approche utilisée dans cette étude doit être développée davantage avant une mise en œuvre à

Published 16 December 2017, updated 7 December 2023 © 2017 Davis; licensee BirdsCaribbean. This is an Open Access article distributed under the terms of the Creative Commons Attribution License (http://creativecommons.org/licenses/by/3.o/), which permits unrestricted use, distribution, and reproduction in any medium, provided the original work is properly cited.

Cockpit Country. Les résultats ont également des implications pour le maintien des espèces d'oiseaux menacées et en danger, compte tenu du manque de clarté quant aux limites, à la bonne gestion des forêts, et à l'application des lois, ainsi qu'aux efforts actuels d'extraction de la bauxite dans la région.

Mots clés Cockpit Country, espèces en danger, espèces menacées, oiseaux, perturbation des forêts

Islands generally have limited area and specialized habitats that support their floral and faunal diversity (McArthur and Wilson 1967, Whittaker 1998). Island species often display characteristics of small populations with restricted ranges, and are thus often susceptible to extinction from human exploitation, predation, disease, competition, climatic change, and habitat alteration (McArthur and Wilson 1967, Lack 1976, Christian *et al.* 1996, Lewis *et al.* 2011).

Habitat disturbance is potentially the most important factor threatening the preservation of viable bird populations (Lawton and May 1995). Species are thought to be sensitive to forest disturbance when their abundance and fitness in remnant forest patches change as the surrounding landscape is fragmented (Walters 1998, Kennedy *et al.* 2010). Habitat degradation often accompanies habitat fragmentation, producing adverse effects that are independent of landscape structure (Lynch and Whigham 1984, Saunders *et al.* 1991). Habitat degradation reduces the size of the area occupied by island species (Saunders *et al.* 1991, Steadman 1997). The smaller the population and area occupied by island species, the more susceptible these populations are to the effects of predation, disease, competition, further habitat alteration, hurricane and storm damage, and climate change (Whittaker 1998, Root *et al.* 2003).

The region identified in Jamaica as "Cockpit Country" was so named because the landform reminded British colonists of the arenas used for cock fighting. Cockpit Country, encompassing approximately 500 km², represents a portion of the spinal karst limestone forest that stretches across north-central Jamaica, bounded along its periphery by a ring of agriculture and human settlements (Fig. 1; Eyre 1995, Koenig *et al.* 2000). This area represents the largest, relatively intact remnant of what was once a contiguous wet limestone forest across central areas of the island. Cockpit karsts comprise steep-sided, bowl-shaped, closed depressions separated by roughly conical peaks. Cockpits average from 100 m to 120 m in depth and walls generally slope from 30° to 40° (Asprey and Robbins 1953). The highest rainfall totals in Cockpit Country occur in the central core, which receives approximately 2,500–3,800 mm annually, with rainfall diminishing towards the periphery where it averages 1,750–2,500 mm (Barker and Miller 1995).

Cockpit Country is particularly rich in avian diversity compared to other old-growth forest patches on the island (Koenig *et al.* 2000). At least 65 of Jamaica's 67 resident breeding land birds have been reported from the area, including 28 of the island's 29 endemic species (BirdLife International 2017). The area represents the largest remaining fragment of the Black-billed (*Amazona agilis*) and Yellow-billed Parrots' (*A. collaria*) historical ranges (Davis 2002). Both occur sympatrically in considerable numbers (Davis 2002), and the area is also one of the strongholds of Black-billed Parrots on the island (Koenig *et al.* 2000). Cockpit Country is considered to be important habitat for a number of Jamaica's other threatened and endangered species

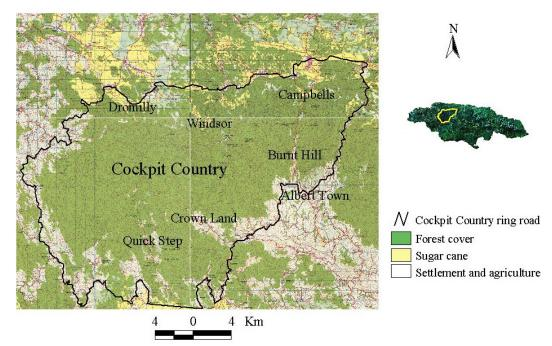


Fig. 1. Cockpit Country in its regional context surrounded by agriculture and other human development.

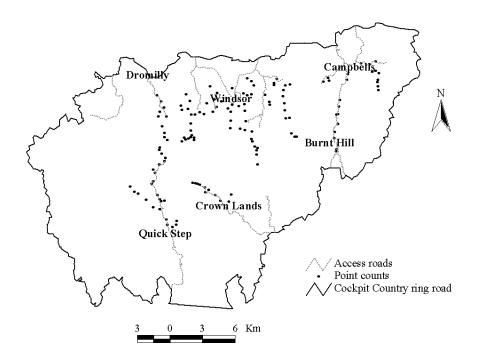


Fig. 2. Main access roads and the distribution of sample points in Cockpit Country, Jamaica.

and subspecies including Plain Pigeon (*Patagioenas inornata exigua*), Ring-tailed Pigeon (*P. caribaea*), Crested Quail-Dove (*Geotrygon versicolor*), Blue Mountain Vireo (*Vireo osburni*), and Jamaican Blackbird (*Nesopsar nigerrimus*), the latter considered to be the most threatened Jamaican endemic species (Raffaele *et al.* 1998, Haynes-Sutton *et al.* 2009). Additionally, Cockpit Country was one of the last known habitats for the now extinct Golden Swallow (*Tachycineta euchrysea euchrysea*; Graves 2014, Proctor *et al.* 2017).

Cockpit Country's Forest Reserve status initially offered the area some formal legal protection from habitat degradation, but a lack of enforcement, lack of clarity about boundaries, general attitudes towards the use of government lands, smallscale agriculture, and timber and yam stick extraction continue to degrade this site (Varty 1991, Barker and Miller 1995, Newman et al. 2014, Williams-Raynor 2015). However, since the area was proposed as a suitable candidate for World Heritage Site status (Eyre 1995), there have been mounting efforts to conserve and preserve this unique ecosystem from the increasing threat of bauxite mining (Williams 2008, Thompson 2013, Newman et al. 2014, Williams-Raynor 2015, Douglas 2016). Jamaica has rich bauxite deposits, and since the 1950s, the industry has made substantial contributions in revenue and employment to the Jamaican economy (Berglund and Johansson 2004). Bauxite extraction, however, typically involves strip-mining, which destroys native vegetation resulting in the loss and degradation of habitat and negative impacts on bird demography (Berglund and Johansson 2004, Kennedy 2009, Kennedy et al. 2011).

Understanding how habitat destruction and degradation impact bird populations is critical for the development of effective conservation strategies for these species. Study of a species' population and distribution within spatially isolated habitats such as Cockpit Country can provide important insights into what these changes could mean for the avian occupants (Whittaker 1998). Species occupying large habitat fragments may be cushioned from extinction processes, but they may be lost from isolated habitats if adequate conservation programs are not implemented (Preston 1962, McArthur and Wilson 1967, Rosenzweig 1995).

In Jamaica, systematic studies of the distribution and abundance patterns of land bird species have rarely been conducted (but see Davis 1998, Douglas 2001). The result is that conservation decisions are often based on data gleaned from anecdotal observation, for example, Jamaica's National Ecological Gap Assessment Report (Ecological Working Group 2009). The aim in this paper is to assess how forest disturbance levels impact land bird distribution patterns in Cockpit Country and the implications for the persistence of the bird community.

Methods

Parrot Surveys

Taking topographical considerations and parrot behavioral traits into account, a modified point transect method was used to survey Amazona parrots in Cockpit Country (Snyder et al. 1987, Bibby et al. 1992). Existing trails and roads were used as transects to establish 140 points across Cockpit Country (Fig. 2). In this region, roads and trails typically run along the edge of or at the bottom of cockpit depressions. A depression, with its rim of limestone hills, defined the survey area around each point (the sample unit—average 0.1 km²), thereby allowing the observer to focus on territorial birds in that restricted space. It was determined from field observations that vocalizing parrots were easily distinguishable up to 300 m away from observers. Points, therefore, were spaced 500 m apart along transects to eliminate the possibility of counting territorial pairs from adjacent depressions. Some trails were fairly straight whereas others doubled back on themselves because of the irregular topography. In such cases, points were spaced more than 500 m apart to minimize

double counting errors and give observers a relatively good view of the area being surveyed so that territorial parrots could be more easily located.

Counts of territorial parrots were made for 2.5 hr at each point from either 0700 to 0930 or 1600 to 1830 during the breeding season (March to June) when birds establish breeding territories and are not flocking and flying off to feeding areas in edge habitat. These periods corresponded to the peak times of countercalling between territorial parrot pairs and to peak activity of nesting pairs (e.g., food transfer; Koenig 1999), and thus, represented the periods of highest detectability. An ethogram was developed (based on all-day observations of parrots in and adjacent to their nest stands) to describe parrot behavior qualitatively so that territorial behaviors could be distinguished from the general parrot activity within the sample unit (Davis 2002). Parrots were determined to be a territorial pair once they remained in one location and counter-called vigorously with another pair for 30 min or more during the count period (Koenig 1999). All territorial pairs heard or observed during the count period were assigned a unique number and their activities within the sample unit were followed and noted on data sheets. These precautions were taken to eliminate counting a pair more than once. All parrot flocks observed during the count period were also noted on the data sheets. An effort was made to count parrots in different locations across Cockpit Country within the same month. Additionally, all observers counted parrots in the same location throughout the study period. These precautions were taken to guard against any disparity in Yellow-billed and Black-billed Parrot territorial behavior as the breeding season progressed across Cockpit Country. It was observed that parrot territorial activity can change because of early nest failure or early fledging, and that Yellow-billed Parrots can be more sensitive to human observers than Black-billed Parrots are in nesting territories (Koenig 1999).

The counting of territorial parrot pairs in Cockpit Country during the 1998 and 1999 parrot breeding seasons was accomplished by three observers—HD, Noel Snyder, and Daville Holmes. All observers were evaluated as to their ability to distinguish between the two species visually and vocally. This was done by cross-checking and correcting observer identification during simultaneous observation from vantage points where both species were easily identified visually. All observers counted parrots in the same region of Cockpit Country during the same time period.

Of the 140 points sampled, HD counted 83 and the two other observers 57 (Snyder n = 5; Holmes n = 52). Seven points were re-surveyed in the 1999 parrot breeding season with more than 80% accuracy (observations at six of the seven points produced the same number of territorial pairs as when first sampled). However, re-surveying all points was not possible during the 1999 breeding season because of time constraints, the number of available observers, and the extensive area that was to be covered during the short study period.

Surveys for Other Bird Species

Other bird species were counted using simple point count methodology (counts of all birds seen or heard within the same sample unit defined for the parrot surveys) at each of the 140 points (Bibby *et al.* 1992). Point counts were conducted for 10 min, where all birds seen and heard were recorded using standard Alpha codes developed by the USGS Bird Banding Laboratory (Pyle *et al.* 1997). Point counts were conducted along transects between 1 day and 1 week following the initial parrot count. Counts were conducted between o600 and 1000, with start time depending on the time it took to hike to some sites. All counts were conducted in the breeding season (March to June).

Vegetation Assessment

Mueller-Dombois and Ellenberg's (1974) Point-Centered Quarter Method (PCQM) was used to determine absolute tree (trunk ≥ 15 cm circumference at breast height [CBH]) density and total and mean basal area at 49 of the 140 sample units. Logistic considerations did not permit an assessment of the vegetation structure within each sample unit. Thus, sites were selected to give an approximate representation of the vegetation structure across the 140 sample units in Cockpit Country. A 100-m transect was established running east to west from the center of each point count location. For sites in the middle of cleared depressions, transects were laid out on hills to the east within the sample unit. Where points were directly on trails, transects were laid out 20 m or more off the trails. Four guarters were established at 10-m intervals along the tape. The distance from the center to the midpoint of the nearest tree in each quarter was measured and its height estimated to the nearest meter. The CBH (1.5 m from the ground) for each of the selected trees was measured, and this was used to calculate the diameter at breast height (DBH).

The quality of the vegetation within all 140 sample units was visually appraised on a 1 to 4 scale of forest disturbance—1 for undisturbed forest, 2 for minimally disturbed forest, 3 for mostly disturbed forest, and 4 for very disturbed forest—according to predefined criteria. These criteria were (a) the presence of large clearings, (b) evidence of past logging activity, (c) evidence of present logging activity, (d) evidence of past agricultural activity, and (e) evidence of present agricultural activity. On this scale, 1 represented none of the above criteria; 2 represented (b), (c), or both; 3 represented (b), (c), (d), or a combination of these; and 4 represented all of the above criteria.

Analyses

The computer software CANOCO version 2.1 (Braak 1988) was used to perform a canonical correspondence analysis (CCA) on the data. CCA is a direct multivariate gradient analysis capable of detecting and relating species composition and distribution patterns to measured environmental variables (Palmer 1993). CCA arranges species, sites, and environmental variables along axes that represent a composite of environmental gradients. CCA statistically distinguishes which of the measured environmental variables are important in influencing bird composition and distribution in Cockpit Country. The relative importance of the axes in explaining species distribution patterns is expressed as eigenvalues and numbered according to diminishing importance, with the first CCA axis having the highest eigenvalue.

The analysis was performed using the forest abundance matrix of 44 species across 140 sample units and a matrix of four environmental variables across the same sites. The environmen-

			Biplot Scores			
Axis	Eigenvalue	% Variance Accounted for by the Axis	East	North	Disturbance	Elevation
1	0.07	56.4	0.73	0.81	2.56ª	-1.37ª
2	0.03	21.0	1.46ª	0.72	0.14	0.75
3	0.02	16.3	0.19	1.19ª	-0.05	-0.71
4	0.008	6.3	-0.31	-0.17	0.19	0.48ª

Table 1. Eigenvalues, biplot scores of the environmental variables, and percent variance accounted for by the four axes derived from the CCA.

^aHighest absolute biplot scores contributing most to explaining each axis. Therefore, axis 1 expresses disturbance and elevation, axis 2 expresses a west to east direction, axis 3 expresses a south to north direction, and axis 4 weakly expresses elevation.

tal variables were forest disturbance (using the qualitative scale described above), elevation, X coordinates expressing an easterly direction, and Y coordinates expressing a northerly direction. The coordinates were included because preliminary assessment of the data seemed to suggest bird distribution patterns were associated with different locations in Cockpit Country. Several species were excluded from the analysis because they occurred at too few points and were likely to mask distribution patterns among habitat specialists (Appendix 1). Spearman rank correlation was used to correlate CCA site scores with data on vegetation structure (tree density, tree height, and mean basal area) for the 49 sample units at which vegetation was measured.

The results were then represented graphically—species as points and environmental variables as arrows—with ordination diagrams, following Braak (1988). ArcView GIS 3.0 (Esri, Redlands, CA, USA) was also used to analyze the spatial abundance patterns of bird species in relation to the first two CCA axes, to further elucidate their influence on bird species distribution patterns.

Results

The first two CCA axes accounted for 77.4% of the variation explained by the analysis, while the third and fourth axes together accounted for 22.6% (Table 1). The following interpretation of the results is therefore restricted to the first two axes. The biplot scores for the environmental variables permitted interpretation of the axes (Table 1). Axis 1 expressed forest disturbance and to a lesser degree elevation. Since the two scores had opposite signs, the forest was less disturbed in higher elevation areas of Cockpit Country. Axis 2 mainly expressed an eastern direction, and to a lesser degree a northern direction and elevation. Thus, high axis 2 scores indicate eastern and north-eastern locations at somewhat high elevations.

The results of the CCA were used to create an ordination diagram as a biplot of species scores and environmental variables (Fig. 3). In order to reduce crowding and create space for plotting the points with less extreme values, axes were restrained in the diagram. Therefore, some species that fall outside the range of values plotted were shown along the edges in the diagram. Bird species with low (negative) axis 1 scores (Fig. 3) were best represented at undisturbed sites. These include Plain Pigeon, Crested Quail-Dove, Jamaican Pewee (*Contopus pallidus*), Blue Mountain Vireo, Rufous-throated Solitaire (*Myadestes genibar*- *bis*), White-eyed Thrush (*Turdus jamaicensis*), Arrowhead Warbler (*Setophaga pharetra*), and Jamaican Blackbird. Conversely, bird species with high (positive) axis 1 scores were best represented at disturbed sites. These include Common Ground-Dove (*Columbina passerina*), Jamaican Mango (*Anthracothorax mango*), Green-rumped Parrotlet (*Forpus passerinus*), Sad Flycatcher (*Myiarchus barbirostris*), Gray Kingbird (*Tyrannus dominicensis*), Loggerhead Kingbird (*T. caudifasciatus*), Yellow-faced Grassquit (*Tiaris olivaceus*), and Black-faced Grassquit (*T. bicolor*).

Axis 2 most strongly reflects a west to east direction, and to a lesser degree south to north and elevation. Thus, bird species such as Yellow-billed Parrot and Yellow-faced Grassquit had their greatest abundance in the east and were towards the top of the ordination diagram (Fig. 3). On the other hand, those species with greatest abundance in the west-e.g., Jamaican Lizard-Cuckoo (Coccyzus vetula), Loggerhead Kingbird, and Greater Antillean Bullfinch (Loxigilla violacea)-were found towards the bottom of the figure. Both Amazona parrot species had negative axis 1 scores relatively close to zero, with Yellow-billed Parrot having a more negative axis 1 score and achieving greatest abundance in the east, while Black-billed Parrot appeared to be more abundant in western Cockpit Country. Several species with axis 1 and 2 scores that were intermediate and close to zero showed no abundance differences related to disturbance or location and were found clustered towards the center of the ordination diagram (Fig. 3). These include the Chestnut-bellied Cuckoo (Coccyzus pluvialis), Jamaican Crow (Corvus jamaicensis), White-chinned Thrush (Turdus aurantius), Bananaquit (Coereba *flaveola*), and Jamaican Oriole (*Icterus leucopteryx*).

Using ArcView GIS to map bird species distributions in relation to axis 1 and 2 facilitated the spatial interpretation of bird distribution patterns in Cockpit Country (Fig. 4). More than 50% of axis 1 high scores occurred in the low-elevation north-central region and the majority of the axis 1 low scores occurred at midto high-elevation sites towards the interior of Cockpit Country. When species abundance for each count was mapped, several species that have a strong association with undisturbed forests were found to attain their greatest abundance in the area of low scores—axis 1 low—for axis 1 (e.g., Plain Pigeon; Fig. 5a). Conversely, several species known to have a strong association with disturbed and open habitats had their greatest abundance outside the area of low scores for axis 1 (e.g., Black-faced Grassquit; Fig. 5b). Black-billed Parrot numbers were similar inside and

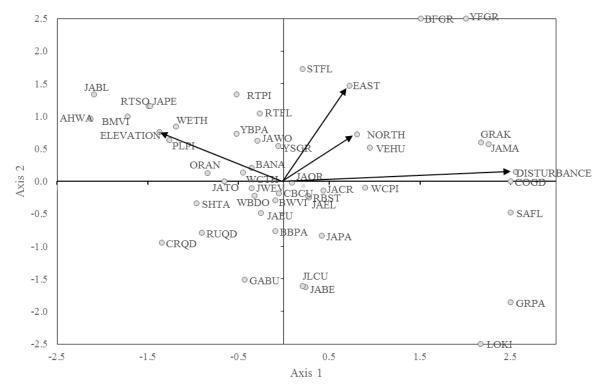


Fig. 3. CCA ordination diagram of 44 bird species and four environmental variables (arrows) from point counts in Cockpit Country, Jamaica. Arrowhead Warbler (AHWA), Bananaquit (BANA), Black-billed Parrot (BBPA), Black-faced Grassquit (BFGR), Blue Mountain Vireo (BMVI), Black-whiskered Vireo (BWVI), Chestnut-bellied Cuckoo (CBCU), Common Ground-Dove (COGD), Crested Quail-Dove (CRQD), Greater Antillean Bullfinch (GABU), Gray Kingbird (GRAK), Green-rumped Parrotlet (GRPA), Jamaican Becard (JABE), Jamaican Blackbird (JABL), Jamaican Crow (JACR), Jamaican Elaenia (JAEL), Jamaican Euphonia (JAEU), Jamaican Mango (JAMA), Jamaican Oriole (JAOR), Olive-throated Parakeet (JAPA), Jamaican Pewee (JAPE), Jamaican Tody (JATO), Jamaican Woodpecker (JAWO), Jamaican Lizard-Cuckoo (JLCU), Jamaican Vireo (JWEV), Loggerhead Kingbird (LOKI), Orangequit (ORAN), Plain Pigeon (PLPI), Streamertail (RBST), Rufous-tailed Flycatcher (RTFL), Ring-tailed Pigeon (RTPI), Rufous-throated Solitaire (RTSO), Ruddy Quail-Dove (RUQD), Sad Flycatcher (SAFL), Jamaican Spindalis (SHTA), Stolid Flycatcher (STFL), Vervain Hummingbird (VEHU), Caribbean Dove (WBDO), White-crowned Pigeon (WCPI), White-chinned Thrush (WCTH), White-eyed Thrush (WETH), Yellow-billed Parrot (YBPA), Yellow-faced Grassquit (YFGR), and Yellow-shouldered Grassquit (YSGR).

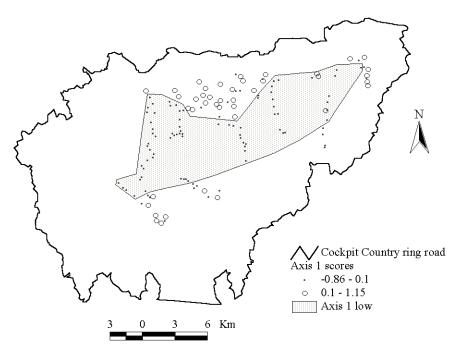


Fig. 4. The main region of low axis 1 scores derived from a CCA of the point count data collected in Cockpit Country, Jamaica.

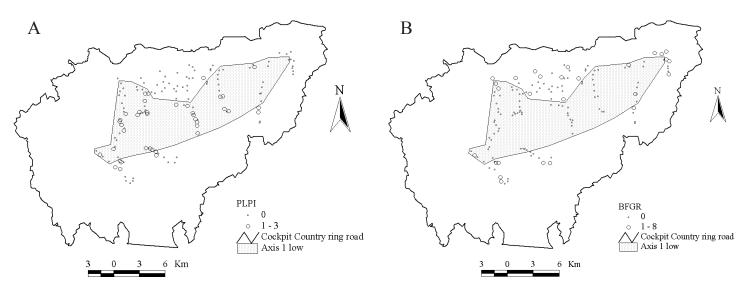


Fig. 5. Distributions of (a) Plain Pigeons and (b) Black-faced Grassquits in relation to CCA axis 1 in Cockpit Country, Jamaica.

outside of the area of low scores for axis 1, with birds concentrated in the north-central areas. On the other hand, Yellow-billed Parrot numbers were slightly greater in the area of low axis 1 scores, with some concentration towards the extreme east of Cockpit Country.

Examining spatial distribution patterns of bird abundance along axis 2 revealed some patterns that were not altogether clear because of the confluence of environmental variables expressed by this axis. Nonetheless, axis 2 scores revealed two areas for spatial analysis: an area of consistently low scores—axis 2 low—in the north-central region and an area of consistently high scores—axis 2 high—in the eastern regions of Cockpit Country. Outside these two distinct areas was a mix of low and high axis 2 scores. Spatial analysis of bird abundance across these two distinct axis 2 areas found clear patterns for several species with axis 1 and 2 scores that were intermediate and close to zero, such as both *Amazona* parrot species. The number of Yellow-billed Parrots for each count was uniformly high in the axis 2 high area and uniformly low in the axis 2 low area (Fig. 6a). In contrast, the number of Black-billed Parrots for each count was fairly high and uniform in the north-central region and varied elsewhere in Cockpit Country (Fig. 6b). Among bird species typically found in disturbed areas, axis 2 scores seemed to indicate the extent to which these species were restricted towards the periphery of Cockpit Country. Species with low axis 2 scores such as the Loggerhead Kingbird were well represented in the disturbed north as well as utilizing disturbed areas penetrating deep into the Cockpit Country forest interior. On the other hand, species with high axis 2 scores such as Black-faced Grassquit and Yellow-faced Grassquit appeared to be more abundant in peripheral than interior disturbed forest.

The Spearman rank correlation analysis showed that axis 1 scores had a significant negative correlation with tree height, and a non-significant but negative correlation with mean basal

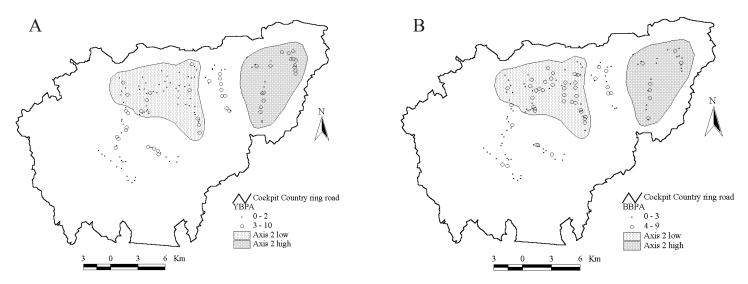


Fig. 6. Distributions of (a) territorial Yellow-billed Parrot pairs and (b) territorial Black-billed Parrot pairs in relation to CCA axis 2 low and high scores in Cockpit Country, Jamaica.

Table 2. Spearman rank correlation of site scores with vegetation structure variables for the first two axes derived from the CCA. *P*-values are given in parentheses. N = 49.

Axis	Tree Density	Tree Height	Mean Basal Area
1	0.15 (0.303)	-0.34 (0.017)*	-0.27 (0.061)
2	-0.22 (0.127)	-0.12 (0.453)	-0.04 (0.784)

*Significant negative correlation of tree height with axis 1.

area of trees (Table 2). Axis 2 showed no correlation with vegetation structure variables.

Discussion

Although the results of this study revealed an inter-relatedness of forest disturbance, elevation, and geographical position, it is clear that past and potentially future forest disturbance and degradation in Cockpit Country will have negative consequences for the persistence of many of Jamaica's threatened and endangered bird species. This evaluation of how avian abundance changes along environmental gradients provides important insight into the bird-habitat relationships in Cockpit Country. Forest disturbance had a clear influence on the abundance and distribution patterns of a number of bird species including Plain Pigeon, Jamaican Pewee, Rufous-throated Solitaire, White-eyed Thrush, Arrowhead Warbler, and Jamaican Blackbird. That these species showed the strongest negative response to forest disturbance suggests their reliance and perhaps interdependency on the island's natural forest ecosystems, making the case for preserving natural ecosystems such as Cockpit Country (Eyre 1995, Anadón-Irizarry et al. 2012).

Species such as the Jamaican Blackbird, whose populations are now restricted to three "habitat islands," are extreme habitat specialists that are vulnerable to even small-scale forest disturbance (Haynes-Sutton et al. 2009, BirdLife International 2017). Due to severe forest disturbance that has reduced the availability of suitable territories, these populations now have diminished dispersal opportunities and are potentially exposed to the effects of climate change, competition, brood parasitism from Shiny Cowbirds (Molothrus bonariensis), and possibly extinction in these habitat fragments. The arrival of Shiny Cowbirds on Puerto Rico in the 1970s led to the near extinction of Yellow-shouldered Blackbirds (Agelaius xanthomus), were it not for human intervention (Wiley et al. 1991, López-Ortiz et al. 2002). Despite these threats, the large numbers of Plain Pigeons (Fig. 5a) in undisturbed sections of Cockpit Country suggest the presence of a breeding population since detections were typically of calling birds. This is encouraging for the conservation of this species, now considered threatened throughout its range because of habitat loss, hunting, and predation by introduced mammals (Raffaele et al. 1998, Rivera-Milán et al. 2003, BirdLife International 2017).

The strong positive association between the distribution patterns of bird species such as Common Ground-Dove, Jamaican Mango, Green-rumped Parrotlet, Gray Kingbird, and Blackfaced Grassquit and open disturbed areas of Cockpit Country is not surprising. Forest disturbance and habitat alterations along the Cockpit Country periphery and at some interior locations (Barker and Miller 1995) appear to have created structural changes in the ecosystem that benefit these species. This suite of birds—a mix of endemic, native, and introduced species—all share common traits of tolerance and preference for open habitat and high levels of forest disturbance (Raffaele *et al.* 1998, Haynes-Sutton *et al.* 2009).

The use of one or more bird species as indicators of habitat quality can serve as an inexpensive but important conservation tool (O'Connell et al. 1998, Guilfoyle et al. 2009) for monitoring forest disturbance effects since birds are some of the most visible, vocal, and widely distributed of all vertebrate species in Cockpit Country. The results in this study suggest a suite of bird species that demonstrate strong positive and negative responses to forest disturbance that could serve as part of a monitoring program aimed at conservation in Cockpit Country. The ecological traits (e.g., nesting behavior, diet guilds, and habitat associations) found within such a group could make them suitable targets that are easy to assess for monitoring the health of the ecosystem. But, the influence of forest disturbance and other variables on the distribution patterns of many bird species assessed in this study was unclear due to the concurrence of some variables which confounded interpretation of the results, suggesting that the methodology and approach are in need of further development before its application as a monitoring tool.

The distribution and abundance of Black-billed Parrot, as assessed in this study, was not strongly influenced by forest disturbance. This species occurred in the same relative numbers at most sites and was better represented in more disturbed areas of Cockpit Country than Yellow-billed Parrot. On the other hand, Yellow-billed Parrots appeared to show a response to forest disturbance as indicated by the larger number of territorial pairs detected within the Cockpit Country interior. That this observed pattern in Yellow-billed Parrot distribution may be the direct result of forest disturbance finds support in results from the study by Koeniq (1999), where Yellow-billed Parrots showed a preference for nesting in trees with larger DBH. Although the Spearman rank correlation analysis of vegetation structure suggests that as forest disturbance became more severe, trees had a tendency to be shorter and have lower mean basal areas, vegetation assessments were not carried out in parrot territories, so the correlation analysis results may not necessarily explain the parrot distribution patterns observed.

The influence of elevation on bird distribution patterns was not easily discernible because of the disproportionate distribution of disturbed sites at low-elevation areas and undisturbed sites at mid- and high-elevation areas in Cockpit Country. This unintended geographic distribution of disturbed and undisturbed sites, a consequence of using existing trails and roads to establish sample units (Fig. 2) because of the rugged and difficult terrain, may have produced the negative relationship between axis 1 and elevation (Table 1), making interpretation of the results difficult.

The concurrence of variables expressed by axis 2 also made interpretation of bird distribution patterns difficult. The presence of forest and non-forest dependent species along axis 2 suggests that a complex set of environmental factors, not measured in this study, produced the distribution patterns observed. But, it is generally agreed that diversity and abundance of birds increases with floristic (tree species richness in each stratum) and structural (number of different strata occurring) vegetative diversity (Perfecto *et al.* 2003, Carlo *et al.* 2004), though the specific mechanisms behind the relationship in ecosystems can be complicated and not easily ascertained (Dietsch *et al.* 2007).

Despite inherent deficiencies in this study (e.g., limited assessment of physical and biotic variables and limited coverage and distribution of sample units), the results suggest that forest disturbance in Cockpit Country negatively impacts the abundance and distribution of ecologically sensitive species. Currently, the ecosystem continues to support a biologically diverse bird community, where no species are missing but some populations are rare. However, increasing threats to the integrity of the oldgrowth forest ecosystem from yam stick and lumber harvesting, bauxite mining, and the still undeclared preserve boundary (Koenig et al. 2000, Williams 2008, Williams-Raynor 2015) may inevitably result in the loss of Jamaica's rare and endangered species, since changes outside the natural range of variation in Cockpit Country forests could disconnect the habitat selection stimuli of individual bird species from factors that ultimately determine their success.

Classifying the sample units according to their distance from forest edge could lead to more meaningful interpretation of the results in this study since the distance of suitable habitat from forest edge can influence bird demography (Kennedy *et al.* 2010). Also, since the results demonstrate that ecologically sensitive species will become rare with forest disturbance and these species tend to have poor dispersal ability through degraded matrix habitats (Kennedy and Marra 2010), future studies should incorporate forest edge/matrix assessments in Cockpit Country to better understand how the matrix may act as a barrier to movement of these species between suitable habitats (Saunders *et al.* 1991, Wiegand *et al.* 2005).

Acknowledgments

This work would not have been possible without the help and assistance of many individuals. First, I want to thank Dr. James Wiley and the late Dr. Peter Vogel for their academic advice, research design, editorial assistance, and encouragement throughout the process. I am forever grateful to Mrs. Catherine Levy without whom this work would not have achieved its genesis. Special thanks must be extended to my research colleagues and field assistants without whom none of this research could have been accomplished: Dr. Noel Snyder, Dr. Susan Koenig, Daville Holmes, Garfield Basant, Simone Bryce, Patrick Lewis, Elma Kay, and Mark Wilson. To the communities and people of Windsor, Coxheath, Cambles, Albert Town, Crown Lands, Quick Step, and Dromilly: Mike Schwartz, Rose Ellis, Mervin "Sugar Belly" Patrick, Franklyn "Dango" Taylor, Ripton Williams, Rupert Smith, Kevin "Starky" Vernon, Southern Trelawny Environmental Agency (STEA), Edgar Spencer, Arthur Salmon, Derrick Lennon, and Hazel Moncriffe, I owe my deepest gratitude.

This work was supported by grants from the Environmental Foundation of Jamaica and the American Bird Conservancy, both administered by BirdLife Jamaica. The Natural Resources Conservation Authority, Wildlife Preservation Trust International, and Grambling Cooperative Wildlife Program provided much appreciated financial and logistic support through internships with the Jamaica Parrot Project and a 1 yr study at Grambling State University, respectively. The following individuals and institutions made in-kind contributions: BirdLife Jamaica provided the vehicle and administrative support, Wolfgang Janetzky made his research station available for accommodations, and Discovery Bay Marine Lab (UWI) provided a room and laundry facilities.

Author Information

Department of Life Sciences, University of the West Indies, Mona, Kingston 7, Jamaica, W.I.; e-mail: <u>inornis@gmail.com</u>

Literature Cited

- Anadón-Irizarry, V., D.C. Wege, A. Upgren, R. Young, B. Boom, Y.M. León, Y. Arias, K. Koenig, A.L. Morales, and W. Burke. 2012. Sites for priority biodiversity conservation in the Caribbean Islands Biodiversity Hotspot. Journal of Threatened Taxa 4:2806–2844.
- Asprey, G.F., and R.G. Robbins. 1953. The vegetation of Jamaica. Ecological Monographs 23:359–412.
- Barker, D., and D.J. Miller. 1995. Farming on the fringe: smallscale agriculture on the edge of Cockpit Country. Pp. 271–292 *in* Environment and Development in the Caribbean: Geographical Perspectives (D. Barker and D.F.M. McGregor, eds.). The Press, University of the West Indies, Kingston, Jamaica.
- Berglund, C., and T. Johansson. 2004. Jamaican deforestation and bauxite mining – the role of negotiations for sustainable resource use. Minerals and Energy - Raw Materials Report 19:2–14.
- Bibby, C.J., N.J. Collar, M.J. Crosby, M.F. Heath, T.H. Johnson, A.J. Long, A.J. Stattersfield, and S.J. Thirgood. 1992. Putting biodiversity on the map: priority areas for global conservation. International Council for Bird Preservation, Cambridge, UK.
- BirdLife International. 2017. Country profile: Jamaica. datazone. birdlife.org/country/jamaica.
- Braak, C.J.F. ter. 1988. CANOCO a FORTRAN program for canonical community ordination by [partial][detrended][canonical] correspondence analysis, principal components analysis and redundancy analysis, version 2.1. Wageningen University, Wageningen, Netherlands.
- Carlo, T.A., J.A. Collazo, and M.J. Groom. 2004. Influences of fruit diversity and abundance on bird use of two shaded coffee plantations. Biotropica 36:602–614.
- Christian, C.S., T.E. Lacher, M.P. Zamore, T.D. Potts, and G.W. Burnett. 1996. Parrot conservation in the Lesser Antilles with some comparison to the Puerto Rican efforts. Biological Conservation 77:159–167.
- Davis, H.A. 2002. Distribution and Population Size of *Amazona* Parrots in Cockpit Country, a Limestone Karst Region of Jamaica. M.S. Thesis. University of the West Indies, Mona, Jamaica.
- Davis, S.M.C. 1998. Bird Communities in the Upper Rio Grande Valley: Effects of Forest Loss, and Degradation in a Buffer Zone of the Blue and John Crow Mountains National Park. M.Phil. Thesis. University of the West Indies, Mona, Jamaica.
- Dietsch, T.V., I. Perfecto, and R. Greenberg. 2007. Avian foraging behavior in two different types of coffee agroecosystem in Chiapas, Mexico. Biotropica 39:232–240.

- Douglas, J.A. 2016. When 'dem come: the political ecology of sustainable tourism in Cockpit Country, Jamaica. Pp. 121–135 *in* Reframing Sustainable Tourism (S.F. McCool and K. Bosak, eds.). Springer Netherlands, Dordrecht, Netherlands.
- Douglas, L. 2001. The Impact of Human Disturbance on Resident and Migrant Birds Occupying the Tropical Dry Forest Life Zone of Jamaica's South Coast. M.Phil. Thesis. University of the West Indies, Mona, Jamaica.
- Ecological Working Group. 2009. Jamaica's national ecological gap assessment report. Government of Jamaica, Kingston, Jamaica.
- Eyre, L.A. 1995. The Cockpit Country: a World Heritage Site? Pp. 259–270 *in* Environment and Development in the Caribbean: Geographical Perspectives (D. Barker and D.F.M. McGregor, eds.). The Press, University of the West Indies, Kingston, Jamaica.
- Graves, G.R. 2014. Historical decline and probable extinction of the Jamaican Golden Swallow *Tachycineta euchrysea euchrysea*. Bird Conservation International 24:239–251.
- Guilfoyle, M.P., J.S. Wakeley, and R.A. Fischer. 2009. Applying an avian index of biological integrity to assess and monitor arid and semi-arid riparian ecosystems. ERDC TN-EMRRP-RQ-01. U.S. Army Engineer Research and Development Center, Vicksburg, MS.
- Haynes-Sutton, A., A. Downer, and R. Sutton. 2009. A Photographic Guide to the Birds of Jamaica. Princeton University Press, Princeton, NJ.
- Kennedy, C., E. Grant, M. Neel, W. Fagan, and P. Marra. 2011. Landscape matrix mediates occupancy dynamics of Neotropical avian insectivores. Ecological Applications 21:1837–1850.
- Kennedy, C.M. 2009. Matrix Effects on Individual and Community-Level Responses of Birds to Forest Fragmentation in Jamaica. Ph.D. Dissertation. University of Maryland, College Park, MD.
- Kennedy, C.M., and P.P. Marra. 2010. Matrix mediates avian movements in tropical forested landscapes: inference from experimental translocations. Biological Conservation 143: 2136–2145.
- Kennedy, C.M., P.P. Marra, W.F. Fagan, and M.C. Neel. 2010. Landscape matrix and species traits mediate responses of Neotropical resident birds to forest fragmentation in Jamaica. Ecological Monographs 80:651–669.
- Koenig, S.E. 1999. The reproductive biology of Jamaica's Blackbilled Parrot (*Amazona agilis*) & conservation implications. DFES Dissertation. Yale University, New Haven, CT.
- Koenig, S., A. Haynes-Sutton, G.R. Proctor, and P. Vogel. 2000. Cockpit Country conservation project: biodiversity assessment. Natural Resource Conservation Authority and the World Bank, Kingston, Jamaica.
- Lack, D. 1976. Island Biology: Illustrated by the Land Birds of Jamaica. University of California Press, Berkeley, CA.
- Lawton, J.H., and R.M. May (eds.). 1995. Extinction Rates. Oxford University Press, Oxford, UK.
- Lewis, D., R. van Veen, and B. Wilson. 2011. Conservation implications of small Indian mongoose (*Herpestes auropunctatus*) predation in a hotspot within a hotspot: the Hellshire Hills, Jamaica. Biological Invasions 13:25–33.

López-Ortiz, R., E.A. Ventosa-Febles, L.R. Reitsma, D. Heng-

stenberg, and W. Deluca. 2002. Increasing nest success in the yellow-shouldered blackbird *Agelaius xanthomus* in southwest Puerto Rico. Biological Conservation 108:259–263.

- Lynch, J.F., and D.F. Whigham. 1984. Effects of forest fragmentation on breeding bird communities in Maryland, U.S.A. Biological Conservation 28:287–324.
- McArthur, R.H., and E.O. Wilson. 1967. The Theory of Island Biogeography. Princeton University Press, Princeton, NJ.
- Mueller-Dombois, D., and H. Ellenberg. 1974. Aims and Methods of Vegetation Ecology. John Wiley and Sons, Inc., New York.
- Newman, M.E., K.P. McLaren, and B.S. Wilson. 2014. Longterm socio-economic and spatial pattern drivers of land cover change in a Caribbean tropical moist forest, the Cockpit Country, Jamaica. Agriculture, Ecosystems & Environment 186:185–200.
- O'Connell, T.J., L.E. Jackson, and R.P. Brooks. 1998. A bird community index of biotic integrity for the mid-Atlantic highlands. Environmental Monitoring and Assessment 51:145–156.
- Palmer, M.W. 1993. Putting things in even better order: the advantages of canonical correspondence analysis. Ecology 74:2215–2230.
- Perfecto, I., A. Mas, T. Dietsch, and J. Vandermeer. 2003. Conservation of biodiversity in coffee agroecosystems: a tri-taxa comparison in southern Mexico. Biodiversity and Conservation 12:1239–1252.
- Preston, F.W. 1962. The canonical distribution of commonness and rarity: part II. Ecology 43:410–432.
- Proctor, C.J., S.E. Inman, J.M. Zeiger, and G.R. Graves. 2017. Last search for the Jamaican Golden Swallow (*Tachycineta e. euchrysea*). Journal of Caribbean Ornithology 30:69–74.
- Pyle, P., S. Howell, and R. Yunick. 1997. Identification Guide to North American Passerines: a Compendium of Information on Identifying, Ageing, and Sexing Passerines in the Hand. Slate Creek Press, Bolinas, CA.
- Raffaele, H., J. Wiley, O.H. Garrido, A. Keith, and J.I. Raffaele. 1998. A Guide to the Birds of the West Indies. Princeton University Press, Princeton, NJ.
- Rivera-Milán, F.F., C.R. Ruiz, J.A. Cruz, M. Vazquez, and A.J. Martinez. 2003. Population monitoring of plain pigeons in Puerto Rico. Wilson Bulletin 115:45–51.
- Root, T.L., J.T. Price, K.R. Hall, S.H. Schneider, C. Rosenzweig, and J.A. Pounds. 2003. Fingerprints of global warming on wild animals and plants. Nature 421:57–60.
- Rosenzweig, M.L. 1995. Species Diversity in Space and Time. Cambridge University Press, Cambridge, UK.
- Saunders, D.A., R.J. Hobbs, and C.R. Margules. 1991. Biological consequences of ecosystem fragmentation: a review. Conservation Biology 5:18–32.
- Snyder, N.F.R., J.W. Wiley, and C.B. Kepler. 1987. The Parrots of Luquillo: Natural History and Conservation of the Puerto Rican Parrot. Western Foundation of Vertebrate Zoology, Los Angeles, CA.
- Steadman, D.W. 1997. Human-caused extinction of birds. Pp. 139–161 *in* Biodiversity II: Understanding and Protecting our Biological Resources (M.L. Reka-Kudla, W.E. Wilson, and W.O. Wilson, eds.). Joseph Henry Press, Washington, DC.
- Thompson, K. 2013. We will pay to save Cockpit Country. Jamaica Observer, Kingston, Jamaica.

- Varty, N. 1991. The status and conservation of Jamaica's threatened and endemic forest avifauna and their habitats following Hurricane Gilbert. Bird Conservation International 1:135–151.
- Walters, J.R. 1998. The ecological basis of avian sensitivity to habitat fragmentation. Pp. 183–192 *in* Avian Conservation: Research and Management (J.M. Marzuff and R. Sallabank, eds.). Island Press, Washington, DC.
- Whittaker, R.J. 1998. Island Biogeography: Ecology, Evolution and Conservation. Oxford University Press, Oxford, UK.
- Wiegand, T., E. Revilla, and K.A. Moloney. 2005. Effects of hab-

itat loss and fragmentation on population dynamics. Conservation Biology 19:108–121.

- Wiley, J.W., W. Post, and A. Cruz. 1991. Conservation of the yellow-shouldered blackbird *Agelaius xanthomus*, an endangered West Indian species. Biological Conservation 55:119–138.
- Williams, P. 2008. Conservationists urge release of Cockpit Country report. Jamaica Observer, Kingston, Jamaica.
- Williams-Raynor, P. 2015. Sutton: bird conservation another incentive to settle Cockpit Country boundary. The Gleaner. Kingston, Jamaica.

Appendix 1. List of avian species recorded in Cockpit Country during bird surveys in 1998 and 1999. Alpha codes are of species included in the correspondence analysis. Neotropical migrants were not included in the study.

Family	Common Name	Scientific Name	Alpha Code
Columbidae	White-crowned Pigeon	Patagioenas leucocephala	WCPI
	Plain Pigeon	P. inornata	PLPI
	Ring-tailed Pigeon	P. caribaea	RTPI
	Common Ground-Dove	Columbina passerina	COGD
	Crested Quail-Dove	Geotrygon versicolor	CRQD
	Ruddy Quail-Dove	G. montana	RUQD
	Caribbean Dove	Leptotila jamaicensis	WBDO
	White-winged Dove	Zenaida asiatica	
	Zenaida Dove	Z. aurita	
	Mourning Dove	Z. macroura	
Cuculidae	Chestnut-bellied Cuckoo	Coccyzus pluvialis	CBCU
	Jamaican Lizard-Cuckoo	C. vetula	JLCU
	Smooth-billed Ani	Crotophaga ani	
Trochilidae	Jamaican Mango	Anthracothorax mango	JAMA
	Vervain Hummingbird	Mellisuga minima	VEHU
	Streamertail	Trochilus polytmus	RBST
Ardeidae	Cattle Egret	Bubulcus ibis	
Accipitridae	Red-tailed Hawk	Buteo jamaicensis	
Todidae	Jamaican Tody	Todus todus	JATO
Picidae	Jamaican Woodpecker	Melanerpes radiolatus	JAWO
Falconidae	American Kestrel	Falco sparverius	
Psittacidae	Olive-throated Parakeet	Eupsittula nana	JAPA
	Green-rumped Parrotlet	Forpus passerinus	GRPA
	Yellow-billed Parrot	Amazona collaria	YBPA
	Black-billed Parrot	A. aqilis	BBPA
Tyrannidae	Jamaican Elaenia	Myiopagis cotta	JAEL
.,	Jamaican Pewee	Contopus pallidus	JAPE
	Sad Flycatcher	Myiarchus barbirostris	SAFL
	Rufous-tailed Flycatcher	M. validus	RTFL
	Stolid Flycatcher	M. stolidus	STFL
	Gray Kingbird	Tyrannus dominicensis	GRAK
	Loggerhead Kingbird	T. caudifasciatus	LOKI
Tityridae	Jamaican Becard	Pachyramphus niger	JABE
Vireonidae	Blue Mountain Vireo	Vireo osburni	BMVI
vireonidae	Jamaican Vireo	V. modestus	JWEV
	Black-whiskered Vireo	V. altiloguus	BWVI
Corvidae	Jamaican Crow	Corvus jamaicensis	JACR
Turdidae	Rufous-throated Solitaire	Myadestes genibarbis	RTSO
	White-eyed Thrush	Turdus jamaicensis	WETH
	White-chinned Thrush	T. aurantius	WCTH
Mimidae	Northern Mockingbird	Mimus polyglottos	WCIE
iviii iiude			

Appendix 1. cont.

Family	Common Name	Scientific Name	Alpha Code
Fringillidae	Jamaican Euphonia	Euphonia jamaica	JAEU
Parulidae	Arrowhead Warbler	Setophaga pharetra	AHWA
Thraupidae	Bananaquit	Coereba flaveola	BANA
	Yellow-faced Grassquit	Tiaris olivaceus	YFGR
	Black-faced Grassquit	T. bicolor	BFGR
	Orangequit	Euneornis campestris	ORAN
	Greater Antillean Bullfinch	Loxigilla violacea	GABU
	Yellow-shouldered Grassquit	Loxipasser anoxanthus	YSGR
Incertae sedis	Jamaican Spindalis	Spindalis nigricephala	SHTA
Icteridae	Jamaican Blackbird	Nesopsar nigerrimus	JABL
	Greater Antillean Grackle	Quiscalus niger	
	Jamaican Oriole	Icterus leucopteryx	JAOR

Cite this article as:

Davis, H. 2017. Forest disturbance has negative consequences for the persistence of Jamaica's threatened and endangered bird species in Cockpit Country. Journal of Caribbean Ornithology 30:57–68. https://doi.org/10.55431/jc0.2017.30(1).57-68